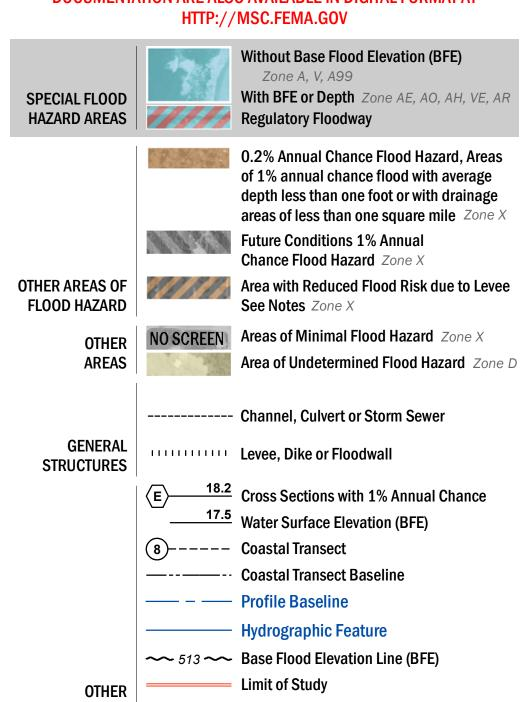


### FLOOD HAZARD INFORMATION

SEE FIS REPORT FOR DETAILED LEGEND AND INDEX MAP FOR FIRM PANEL LAYOUT THE INFORMATION DEPICTED ON THIS MAP AND SUPPORTING **DOCUMENTATION ARE ALSO AVAILABLE IN DIGITAL FORMAT AT** 



**Jurisdiction Boundary** 

**FEATURES** 

## **NOTES TO USERS**

For information and questions about this Flood Insurance Rate Map (FIRM), available products associated with this FIRM, including historic versions, the current map date for each FIRM panel, how to order products, or the National Flood Insurance Program (NFIP) in general, please call the FEMA Map Information eXchange at 1-877-FEMA-MAP (1-877-336-2627) or visit the FEMA Flood Map Service Center website at http://msc.fema.gov. Available products may include previously issued Letters of Map Change, a Flood Insurance Study Report, and/or digital versions of this map. Many of these products can be ordered or obtained directly from the website.


Communities annexing land on adjacent FIRM panels must obtain a current copy of the adjacent panel as well as the current FIRM Index. These may be ordered directly from the Flood Map Service Center at the number

For community and countywide map dates refer to the Flood Insurance Study report for this jurisdiction.

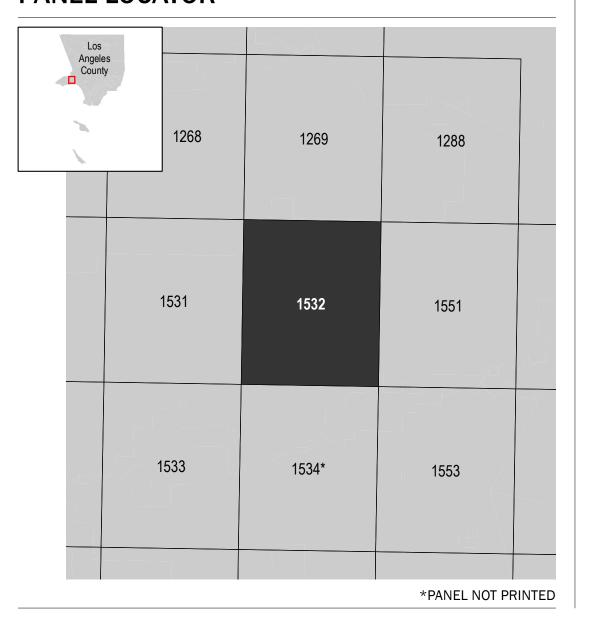
To determine if flood insurance is available in this community, contact your Insurance agent or call the National Flood Insurance Program at 1-800-638-6620.

Base map information shown on this FIRM was derived from multiple sources. Vector base map data was provided by the Los Angeles County Department of Public Works and the Los Angeles County GIS Department. Digital ortho imagery was collected by the U.S. Department of Agriculture National Agriculture Imagery Program (NAIP). This imagery was flown in 2014 and was produced with a 1-meter ground sample

# **SCALE**



## **PANEL LOCATOR**



#### NATIONAL FLOOD INSURANCE PROGRAM FLOOD INSURANCE RATE MAP

LOS ANGELES COUNTY, **CALIFORNIA** and Incorporated Areas



**Panel Contains:** COMMUNITY CALABASAS, CITY OF LOS ANGELES COUNTY

National Flood Insurance Program

FEMA

NUMBER PANEL SUFFIX 1532 060749 065043

**REVISED PRELIMINARY** 3/16/2018

> **VERSION NUMBER** 2.3.3.2 **MAP NUMBER** 06037C1532G **MAP REVISED**